DHEC Living Shorelines Working Group CRS Activity 420 - Open Space Preservation





Agenda



Background on Community Rating System (CRS) Program

Interface of CRS and Living Shorelines

► Folly Beach, SC CRS Open Space





Goals of the CRS

- 1. Reduce and avoid flood damage to insured buildings
- 2. Strengthen and support the insurance aspects of the NFIP
- 3. Foster comprehensive floodplain management





National Flood Insurance Program
Flood Insurance Manual

May 2011 Revised October 2011 Revised May 2012 Revised October 2012 Revised January 2013 Revised May 2013







CRS Coordinator's Manual

CONTENTS Section Page Foreword . iii 100 Introduction. 100-1 110 Program Overview .. 110-1 120 Glossary 120-1 200 Procedures . 200-1 210 Requesting CRS Credit. .210-1 220 Credit Calculation 220-1 230 Verification ... 230-1 240 CRS Community Self Assessment. .240-1 300 Public Information Activities. 300-1 310 Elevation Certificates. .310-1 320 Map Information Service . 320-1 330 Outreach Projects. 330-1 340 Hazard Disclosure. 340-1 350 Flood Protection Information. 350-1 360 Flood Protection Assistance.. 360-1 370 Flood Insurance Promotion. .370-1 400 Mapping and Regulations. 400-1 410 Flood Hazard Mapping . .410-1 420 Open Space Preservation 430 Higher Regulatory Standards .420-1 430-1 440 Flood Data Maintenance. .440-1 450 Stormwater Management .450-1 500 Flood Damage Reduction Activities ... 500-1 510 Floodplain Management Planning. 510-1 520 Acquisition and Relocation . 520-1 530 Flood Protection ... 530-1 540 Drainage System Maintenance.. 540-1 600 Warning and Response 610 Flood Warning and Response ... 600-1 610-1 620 Levees 620-1 630 Dams. .630-1 CRS Coordinator's Manual vi Edition: 2017



National Flood Insurance Program Community Rating System

Coordinator's Manual

FIA-15/2017





4



4 Series of Activities

300 Public Information Flood-prone areas of San Francisco Bay Santa Clara County **Coyote Watershed** 400 Mapping and Regulations 500 Flood Damage Reduction 600 Warning and Response s important to purchase flood insurance ooding occurs. Contact your insurance ager WFIP at <u>www.fema.gov/nfip/infocon.htm</u> or 58-CALL-FLOOD, ext. 100. MILES AHEAD LOCAL TRAFFIC ONLY dhec

4 Series of Activities



000000					-	· · ·		12.2
			Max	400 Series: Mapping and Regulations			Max	
		Certificates)		1.55 A 1.5 M 1.	•		in Mapping)	
a	1	Elevation Certificates (after CRS application d	38		a	NS	New study	29
b		Elevation Certificate on post-FIRM buildings	48		b	LEV	Leverage	N/A
		Elevation Certificate on pre-FIRM buildings	30		c	SR	State review	6
		mation Service)			d		Higher study standards	16
а	MI1	Providing insurance information from the FIRM	30		e		Floodway standard	11
b	MI2	LiMWA/floodway info/CBRS area	20				Special hazards mapping	5
С	MI3	Other flood problems not shown on FIRM	20		g		Cooperating technical partner	13
d	MI4	Flood depth data	20	420 (Open Space Preservation)				
е	MI5	Special flood-related hazards	20		a		Preserved open space	1,45
f	MI6	Historical flood information/repetitive flood los:	20		b	DR	Deed restriction	5
g	MI7	Natural floodplain functions	20				Natural functions open space	17
330 (O	utreach	Projects)			d		Special hazards open space	5
а	OP	Outreach projects	200		е	OSI	Open space incentives	25
b	FRP	Flood response preparations	50		f	LZ	Low density zoning	60
с	PPI	Program for Public Information bonus	80		g	NSP	Natural shoreline protection	12
d	STK	Stakeholder bonus	50	430	(Hi	igher R	egulatory Standards)	
340 (Ha	azard Di	isclosure)			a	DL	Development limitations	1,33
а	DFH	Real estate agent disclosure of SFHA	35		b	FRB	Freeboard	50
b	ODR	Other disclosure requirements	25		С	FDN	Foundation protection	8
с	REB	Real estate brochure	12		d	CSI	Cumulative substantial improvement	9
d	DOH	Disclosure of other hazards	8		е	LSI	Lower substantial improvements	2
350 (FI	ood Pro	tection Information)			f	PCF	Protection of critical facilities	8
a	LIB	Library	10		g	ENL	Enclosure limitations	24
b	LPD	Locally pertinent documents in the library	10		h	BC	Building code	10
с	WEB	Website	105		i	LDP	Local drainage protection	12
360 (FI	ood Pro	tection Assistance)			j	MHP	Manufactured home park	1
a	PPA	Property protection advice	40		k	CAZ	Coastal A Zone regulations	65
b	PPV	Advice after a site visit	45		L	SHR	Special hazards regulations	10
с	FAA	Financial assistance advice	15	1	m		Other higher standards	10
d	TNG	Training	10		n	SMS	State mandated standards	2
370 (FI		urance Promotion)			0	RA	Regulations Administration	6
a	FIA	Flood insurance assessment	15					
b	CP	Coverage plan	15					
c	CPI	Plan implementation	60					
d	TA	Technical assistance	20					

19 Activities

94 Elements of Credit



Benefits to a Community

Benefits

- Money stays in the community
- ✓ Insurance savings offset costs
- Better organized programs
- ✓ Technical assistance
- Public information builds constituency
- Incentive to keep implementing
- Community pride



Rain happens







\$150

CRS



\$100

Taxes





Interface of CRS and Living Shorelines

- Activity 420 Open Space Preservation
 - OSP Credit
 - NFOS Credit
 - NSP Credit
 - OSI (Open Space Incentives)
- Activity 430 Higher Regulatory Standards
 - CER Credit (Coastal Erosion-Hazard Regulations)
 - OHS Credit (Other Higher Standards)
- Activity 510 Floodplain Management Planning
 - NFP Credit Natural Floodplain Functions Plan

► Folly Beach, SC – Open Space Preservation





Objectives:

- (1) Prevent flood damage by keeping floodprone lands free of development, and
- (2) Protect and enhance the natural functions of floodplains.





Manual Page 420-4

422.a Open space preservation (OSP)

Credit criteria

(1) Parcel must be in the regulatory floodplain

SFHA + areas regulated in the X Zone







Manual Page 420-4

(2) Parcel must be "open space""Open space" = no buildings, storage, or filling





Manual Page 420-4

"Open space" does not include

(a) Parcels not counted in the impact adjustment map (open bodies of water, federal land, etc..)





Manual Page 420-4

"Open space" does not include

(b) Areas with impervious surfaces





Manual Page 420-4

"Open space" does not include

(c) Areas with buildings on them





"Open space" does not include

(d) Where fill, storage, or other encroachments are allowed





Manual Page 420-5

"Open space" does not include

(e) Streets, railroad, levee, linear rights of way, etc..





Manual Page 420-5

"Open space" does not include

- (e) Streets, railroad, levee, linear rights of way, etc..
 - Including ditch or channel rights of way







Manual Page 420-5

"Open space" does not include

- (e) Streets, railroad, levee, linear rights of way, etc..
 - Exception: waterside greenways







Manual Page 420-6

"Open space" does not include

(f) Land not intended to be preserved as open space







(3) Parcel must be preserved as "open space"

(a) Publicly owned land, city park, beach, school field, etc.





(3) Parcel must be preserved as "open space"

(b) Private wildlife or nature preserve, church camp, scout camp, hunting club, non-profit golf course







- (3) Parcel must be preserved as "open space"
- (c) Prohibitory development regulations (no buildings, filling or storage)

<u>Zoning Districts</u> Commercial Single Family Res. Conservation



Manual Page 420-6



Credit Points

OSP = 1,450 points, based on the amount of the SFHA that is preserved as open space

Impact Adjustment

OSP credit is adjusted based on the ratio of preserved open space areas in the regulatory floodplain to the area of the SFHA. Section 403 has additional information on impact adjustments for areas. The areas qualifying for OSP need to be marked on an impact adjustment map.

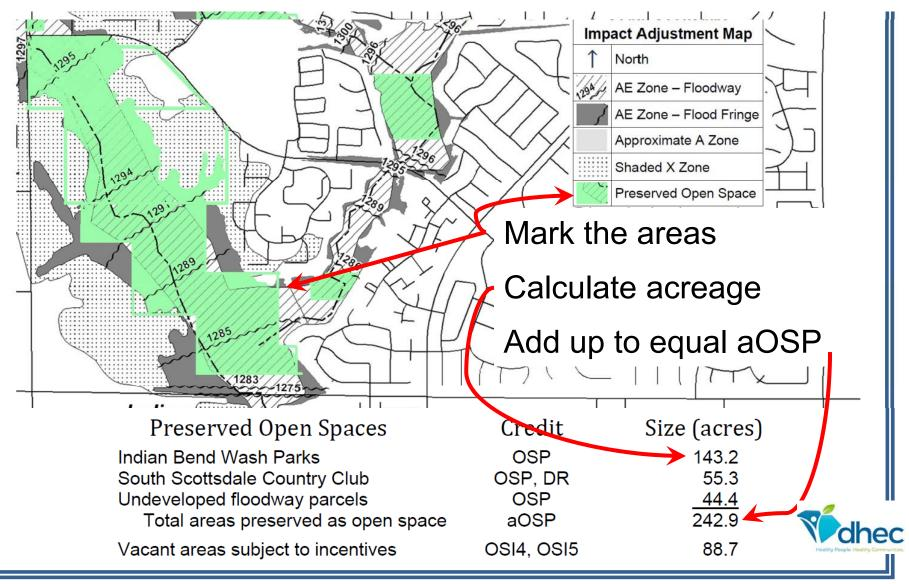
 $rOSP = \underline{aOSP}$, where aSFHA

aOSP = the size of the area(s) preserved as open space (OSP) in the regulatory floodplain, and

aSFHA = the size of the community's SFHA shown on its FIRM









422.c Natural functions open space (NFOS)

Open space in its natural state provides more benefits:

- Flood storage
- Reduced sedimentation
- Water quality
- Aquifer recharge
- Richer soils
- Biodiversity
- Habitat





NFOS1 Parcel in its natural state

Examples:

- Areas not built on
- Restored to natural state
- Designated by recognized program
- Not credited:
- Scenic designation
- Recreational areas
- Clear cutting allowed
- Dune/beach nourishment






NFOS2 Parcel in its natural state

Designated in Plan:

- Areas not built on
- Restored to natural state
- Designated by recognized program
- Parcels credited in NFOS1
- **Types of Plans**
- Habitat Protections
- Habitat Conservation
- Habitat Restoration
- Fish & Wildlife or State Approved





NFOS3 Parcel in its natural state

Designated as Critical Habitat:

- Areas not built on
- Restored to natural state
- Designated by recognized program
- Parcels credited in NFOS1
- Threatened or endangered species
- Types of Plans
- Habitat Protections
- Habitat Conservation
- Habitat Restoration
- Fish & Wildlife or State Approved



U.S. FISH AND WILDLIFE SERVICE





NSP Natural Shoreline Protection

Natural channels and shorelines:

- Protect natural floodplain functions
- Create places for aquatic and riparian habitat
- Allow channels & shorelines to follow their natural processes
- Encourage natural channels & shorelines that provide water quality benefits for runoff







420 – Open Space Preservation Manual Page 420-30/31

NSP Natural Shoreline Protection

Natural channels and shorelines:

- 1. The Program or Regulation to protect natural shorelines must prohibit:
 - For channels Riprap, armoring, channel alterations, dredging, filling, grubbing or removing vegetation.
 - For shorelines, lakes or oceans alterations to a beach including nourishment projects, alteration to sand dunes and construction of seawalls, bulkheads, armoring or other shoreline stabilization structures





420 – Open Space Preservation Manual Page 420-30/31



NSP Natural Shoreline Protection


Natural channels and shorelines:

- 2. The Program or Regulation may allow:
 - Human alterations that benefit the natural floodplain functions, such as removing a levee, restoring habitat, or planting to preserve sand dunes, provided the projects don't prevent channel or shoreline movement or reduce other natural floodplain functions



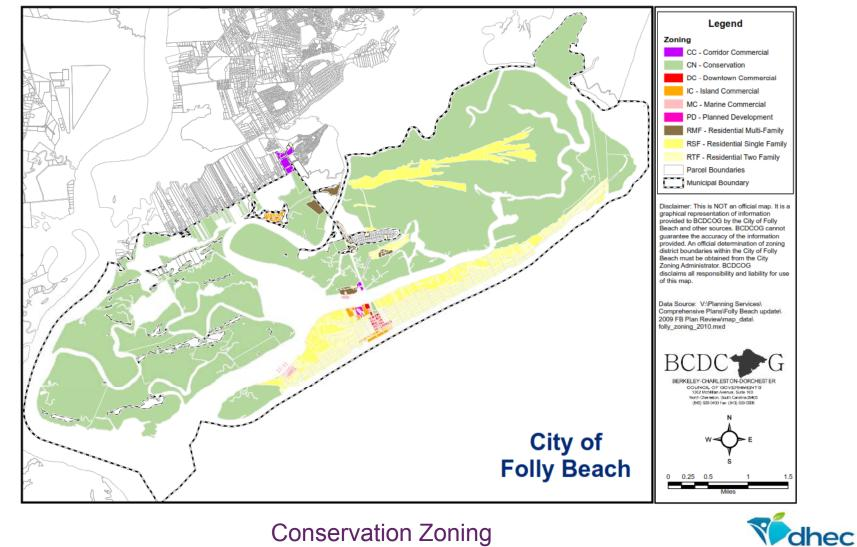




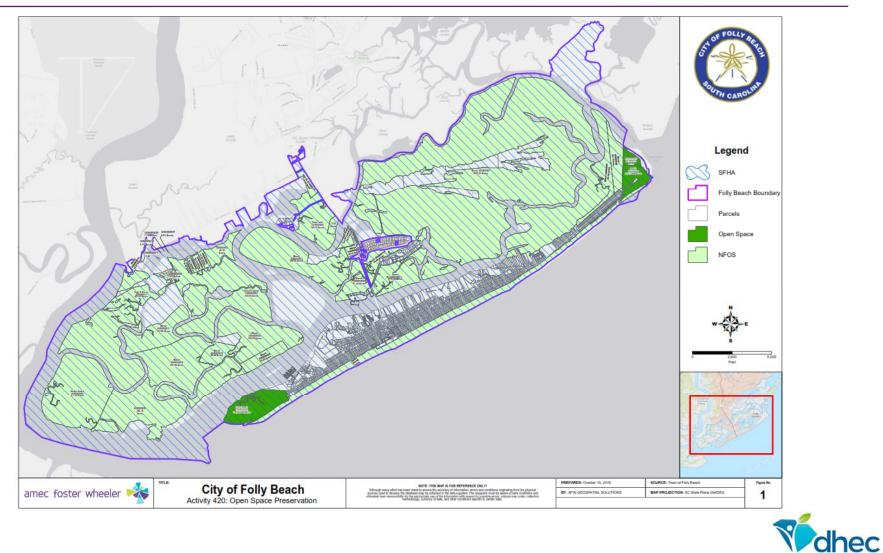














PID	Owner Address	OS Acreage	NFOS Parcel
3280000006	SINGLETON SUVESTER L SR SINGLETON BRENDA A, 5477 MARIE ST NORTH CHARLESTON , SC 29406-3811	61.49	Yes
3310000019	CLAM FARM PARTNERSHIP LLC , 3510 WILMOT AVE COLUMBIA, SC 29205-2729	12.42	Yes
3280000110	LITTLE OAK ISLAND COMMUNITY ASSOCIATION, 349 FOLLY RD CHARLESTON, SC 29412-2508	44.88	Yes
3280000001	COOKSEY JOAN M BERRY ALLENE M, 2223 FOLLY RD CHARLESTON , SC 29412-9542	14.77	Yes
3290000010	HORLBECK JOHN W ETAL, 203 KENILWORTH RD SUMMERVILLE , SC 29485-3494	5.16	Yes
4500000024	GPS PARTNERS LLC , 1741 MIDDLE ST SULLIVANS ISLAND , SC 29482	49.84	Yes
4500000005	K AND A ACQUISITION GROUP LLC, 25 PAGE AVE ASHEVILLE , NC 28801-2707	2525.43	Yes
4500000006	SOUTH CAROLINA DEPT OF NATURAL RESOURCES, 1000 ASSEMBLY ST COLUMBIA , SC 29201-3117	59.20	N/A
3290000008	GREEN CHAS E , 1948 SOL LEGARE RD CHARLESTON , SC 29412-8522	1.07	Yes
3290000001	WILDER HARRISON EST , 1892 SOL LEGARE RD # A CHARLESTON , SC 29412-8535	48.78	Yes
3290000011	LAFAYETTE JOHN EST OF , 0 PO BOX 12446 CHARLESTON , SC 29422-2446	11.47	Yes
450000008	STONAKER DOLORES VAUGHAN ETAL, 812 CANARY DR CHARLESTON , SC 29414-5459	63.10	Yes
3290000012	HOLLINGS ADOLPH G CORNISH GEORGE R F JR, 126 CHURCH ST CHARLESTON , SC 29401-2907	12.97	Yes
4500000001	BARRON DAVID H , 25786 GEORGETOWN STATION WASHINGTON , DC 20007	423.43	Yes
4500000028	FITZSIMMONS PATRICK, 0 PO BOX 51 SULLIVANS IS, SC 29482-0051	53.22	Yes
4500000025	CRAIGIE JAMES E , 586 WATER TURKEY RETREAT CHARLESTON , SC 29412-9047	336.29	Yes
3290000006	HORLBECK JOHN WILCOX ETAL, 203 KENILWORTH RD SUMMERVILLE , SC 29485-3494	418.09	Yes
4500000007	SOUTH CAROLINA DEPT OF NATURAL RESOURCES, 1000 ASSEMBLY ST COLUMBIA , SC 29201-3117	20.55	N/A
3280000004	BATES BOBBIE JEAN ETAL , 0 PO BOX 487 BLACKVILLE , SC 29817-0487	10.16	Yes
3290000004	SINGLETON SARAH, 618 FLEMING RD CHARLESTON, SC 29412-2415	8.70	Yes
3280000013	LITTLE OAK ISLAND COMMUNITY ASSOCIATION, 349 FOLLY RD CHARLESTON, SC 29412-2508	170.49	Yes
3290000009	ALLEN MARILYN ETAL, 133 HESTER ST CHARLESTON , SC 29403-3203	1.19	Yes
3290000003	GAILLARD JOSEPH EST , 2076 SOL LEGARE RD CHARLESTON , SC 29412-8528	10.14	Yes
3290000007	WILDER CHRISTINA, 20208 116TH AVE SAINT ALBANS, NY 11412-3210	2.91	Yes
3310000002	CLAM FARM PARTNERSHIP LLC , 3510 WILMOT AVE COLUMBIA , SC 29205-2729	145.12	Yes
4500000004	MULVIHILL DENISE , 0 PO BOX 988 FOLLY BEACH , SC 29439	251.58	Yes
3290000002	WILDER HARRISON EST , 1892 SOL LEGARE RD # A CHARLESTON , SC 29412-8535	11.24	Yes
3280000003	TRULUCK ISLAND LLC , 1014 SAINT ANDREWS BLVD CHARLESTON , SC 29407-7139	304.99	Yes
4500000015	CITADEL THE MILITARY COLLEGE OF SOUTH CAROLINA THE, 0 THE CITADEL CHARLESTON, SC 29409-0001	133.96	Yes
4500000002	SNAKE LLC , 4390 BELLE OAKS DR STE 100 N CHARLESTON , SC 29405-8559	377.92	Yes
4500000009	SC PRIME PROPERTIES LLC , 103 PARIS LN SUMMERVILLE , SC 29483-9737	93.56	Yes
4500000003	SIRISKY FAMILY TRUST INC , 1422 RIVER FRONT DR CHARLESTON , SC 29407-3610	285.76	Yes
3310000170	KINGS FLATS LLC , 230 ADLEY WAY GREENVILLE , SC 29607-6511	19.84	Yes
3250000001	CHARLESTON COUNTY PARK RECREATION AND TOURIST DISTRICT, 861 RIVERLAND DR CHARLESTON , SC 29412-3107		
	Beach SC Publically owned Beach	265.98	
	Total Open Space Preservation Acreage	6390.53	
	,	Total NFOS Acreage	
	Total Acreage of the SFHA	10069.47	
	OSP/SFHA	63%	



Questions





